Tsunami preparedness in the US Virgin Islands

Jacqueline J. Heyliger

Deputy Director
Virgin Islands Territorial Emergency
Management Agency
(VITEMA)

Roy Watlington

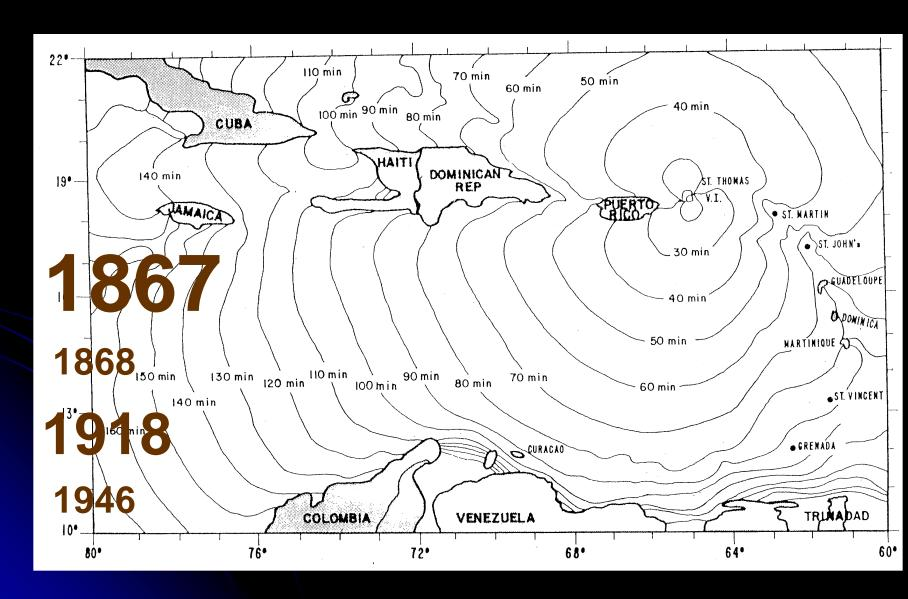
Professor
University of the Virgin Islands
(UVI)



National Tsunami Hazard Mitigation Program Seattle, Washington




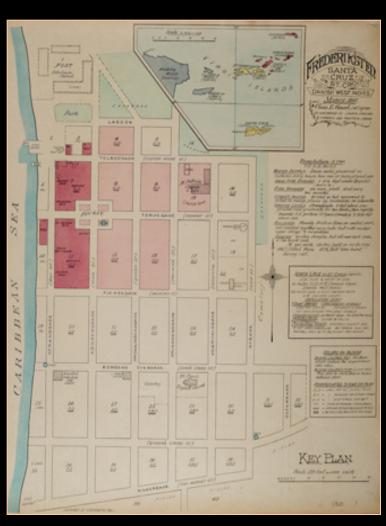
Tsunamis impacting the USVI



Frederiksted, St. Croix 1867







Charlotte Amalie, St. Thomas 1867


The tsunami followed a devastating hurricane by two weeks.



Who's who at VITEMA

- Relation to the VI National Guard
- VITEMA EOC Staff
 - State Director
 - Deputy Directors STT, STX, STJ
 - State Hazard Mitigation Officer
- Consultants/Advisors
 - Christa von Hillebrandt, PRSN, CaRA
 - Aurelio Mercado, UPRM, CaRA
 - Roy Watlington, CaRA
 - Elizabeth Ban, VI EPSCoR
 - William Young, Red Cross

ST. THOMAS



At risk today







The physical circumstances at Magens Bay, St. Thomas, require careful mitigation planning for tsunami threats.



Where should beach-goers run? How would you inform them?

USVI activities towards "tsunami readiness"

- Establishing 24-7 points of contact
- Defining inundation zones for the entire territory
- Identifying specific locations for achieving "tsunami ready" designation.
 - Central Frederiksted, St. Croix
 - Gallows Bay, St. Croix
 - Hovensa, St. Croix
 - Cruz Bay, St. John
 - UVI lower campus, St. Thomas
 - Carenage (Frenchtown), St. Thomas
- Identifying escape routes, preparing brochures, developing public alert systems

Other USVI tsunami-related activities

- Educating VITEMA staffers, other EOC principals, etc. on tsunami warning and response
- Supporting PR Seismic Network in the USVI
- Supporting the development of a Caribbean
 Tsunami Warning Center
- Gaining UVI and UPRM technical assistance in "tsunami readiness" with NTHMP support

QUESTIONS