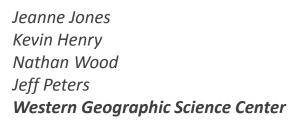
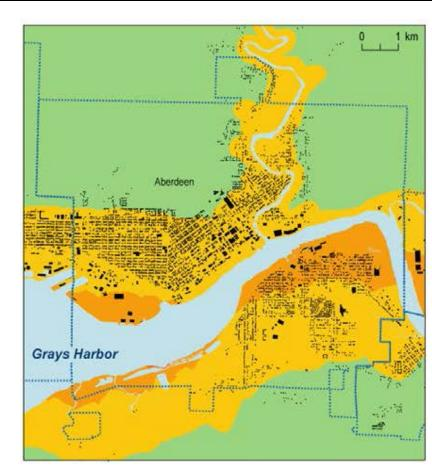


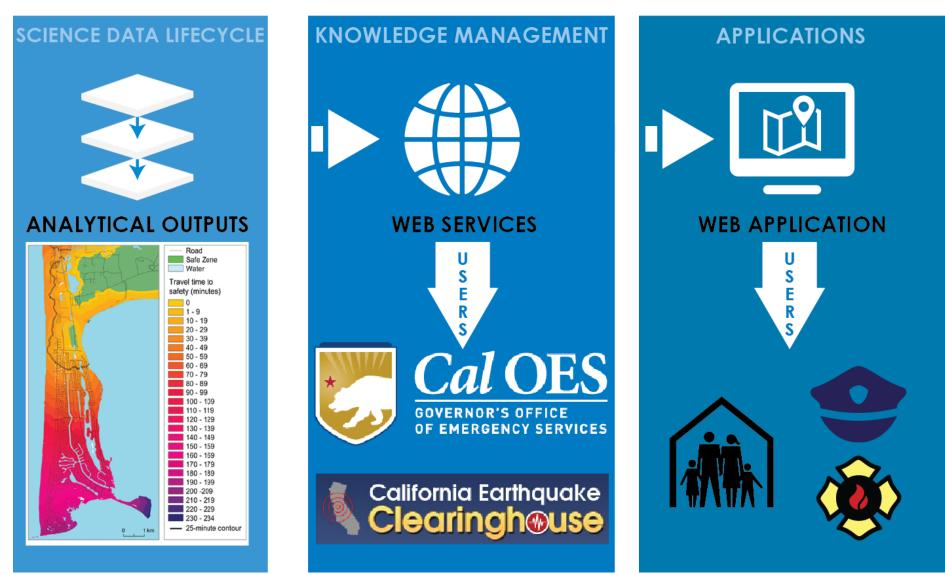
## Visualizing and accessing tsunami pedestrian-evacuation modeling results via the web



U.S. Department of the Interior U.S. Geological Survey



### A DATA MANAGEMENT AND VISUALIZATION FRAMEWORK FOR COMMUNITY VULNERABILITY TO HAZARDS



# Potential Application Framework to show evacuation-modeling results

#### **Parameters**

#### **Travel Speed**

- Slow Walk
- Fast Walk
- Run (to be added)

#### Bridges

• In service/out of service

Above parameters adjust the dataset to be displayed on the map

#### **Evacuation Delay**

Adjusts legend to account for extra time

#### **Population Exposure**

Displays exposed population totals in 3d grid or lattice

