

Tsunami Plans, Maps, and Procedures (PMPs)

Essential Tsunami Preparedness

US ←⇒ International:
Sharing of Experience
Pacific Partnership 2013
(US - NZ - Australia - 6 Pacific countries)











ITIC New Training Course on Essential Tsunami Preparedness: Evacuation plans, Maps and Procedures

Nicolás Arcos, Laura Kong, Brian Yanagi UNESCO/IOC – NOAA International Tsunami Information Center

Course Development Team

Bernardo Aliaga (UNESCO/IOC; Dr. Diego Arcas (NOAA PMEL) David Coetzee, NZ MCDEM; Christa von Hillebrandt (NOAA CTWP) Mylene Villegas (Philippine Institute of Volcanology and Seismology (PHIVOLCS) George Crawford (former WA EMD); Tim Walsh (WA DNR)

PTWS Medium-Term Strategy 2014-2021

Three Pillars:

- Risk
 Assessment and Reduction
- Detection, Warning and Dissemination
- 3. Disaster
 Management
 and Preparedness
 - Public education,
 Emergency planning and Response

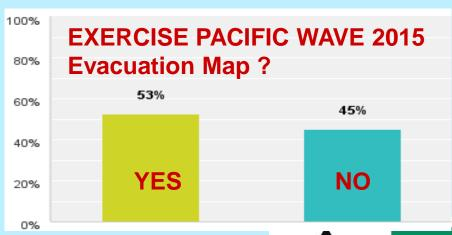


Otsuchi, Japan. 2011 Great East Japan Earthquake and Tsunami

PTWS Next Priority (5 yrs) – Preparedness

Following 1 October 2014 New Products start, the next PTWS priority focus is <u>Preparedness</u>

- ➤ Communities must know what to do and where to go when a tsunami is imminent (> 50% lack plans)
- ➤ ITIC capacity building course —Tsunami Evacuation Plans, Maps, Procedures











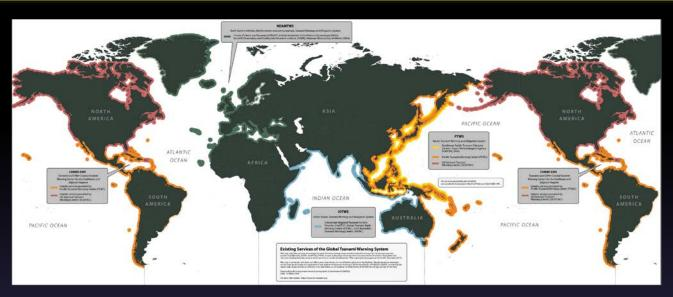


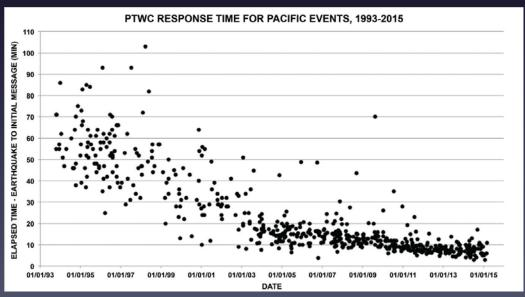







PTWS Today & Tomorrow

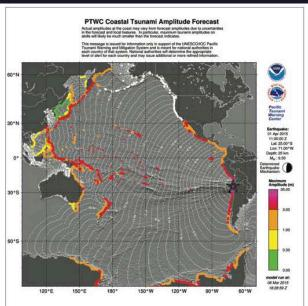





Real-time Tsunami Forecasts available – PTWC models

- SIFT forecasts calibrated by DART observations, with detailed inundation forecasts if SIMS available (US)
- RIFT forecasts using real earthquake source (W-phase CMT), for all coasts around the world







Example of PTWC New Enhanced Products for an extreme tsunami scenario, M9.5 earthquake and tsunami off the northern coast of Chile. (Credit: PTWC)

Tsunami Evac PMP Course: 2015-2016

GOAL: Produce reliable tsunami evacuation maps working with communities and govt agencies. Course globally applicable Standardized tools and methodologies

- 1. Announcement and call for applications
 - May 2015, Honduras selected (1 Pacific, 1 Caribbean)
- 2. Pilot Kick-off, June 2015
 - Stakeholders coordination meeting
 - Brief on process. ID communities/agencies/govt/NGO
- Linked training workshops, 1 year start July 27
 - Start with modelling, End with functional exercise
- 4. IOC Publication: 2017
 - Review / Endorse by Intergovernmental Coord Groups (Pacific, Carib, Indian, Med), Global TOWS WG
 - IOC Manual: Tsunami Evac Plans, Maps, Procedures
- 5. Simultaneous pilot in a Pacific Island country?

Course Development - Partners

- □ ITIC lead, in collaboration with New Zealand, Philippines, USA, UNESCO IOC, PTWS WGs, Global TOWS WG etc
- □ Course Development Team Warning, Modelling, Disaster Mgmt, Community
 Preparedness, Educ/Outreach experts



New Zealand

- Pilot country feedback
- PTWS Task Team Evac Planning and Mapping (draft)
 - Chair Dr. Laura Kong, Director, ITIC
 - Topical and Regional experts and/or resource people
 - Caribbean: Alison Brome, Caribbean Tsunami Information Center
 - Central America: Norwin Acosta, Nicaragua, INETER
 - Indian Ocean: Ardito Kodijat, Indian Ocean TIC
 - SE Pacific: Representative, NDMO, and Chair, SE Pacific WG
 - SW Pacific: 'Ofa Fa'anunu, Tonga Met Svcs; Chair, PTWS SW WG
 - DRR / Comm Preparedness: Julie Leonard, USAID, PTWS WG 3 VC

Trai: Modeling for Inundation Mapping

1. Simple approach:

- Historical observations provide value of maximum tsunami run-up in locality
- This constant value of maximum run-up will be used to determine inundation line everywhere in the community

2. Refined approach:

- Historical seismic events are used as tsunami sources in hydrodynamic models.
- Hydrodynamic models are used to compute tsunami inundation and run-up. Variable maximum run-up will be used at different locations

3. Sophisticated approach:

- A Credible Worst Case scenario is evaluated from all available data (historical, seismic, tectonic)
- Hydrodynamic models are used to compute tsunami inundation and run-up. Variable maximum run-up will be used at different locations

Five (5) Trainings (2015-2016)

1. Tsunami Modelling, July 27-21, 2015

ComMIT (PMEL) modelling tool – science, uncertainty, sources, DEMs, how to run, interpreting results

2. Inundation mapping – January 2016

- Identify tsunami scenario sources maximum considered EQ Expert Meeting, early January 2016
- Country uses modeling software to create inundation maps using tsunami sources, late Jan – Feb 2016

3. Evacuation mapping – April 2016

- Quality control Pilot country present and vet inundation map results with modeling experts
- Going from science maps (inundation) to evacuation maps (public safety). Drawing lines, Tsunami Evacuation modelling guidelines, Signage, Walking routes

Five (5) Trainings (2015-2016)

4. Standard Operating Procedures, June 2016

- Tsunami Warning and Emergency Response Training – Plans and Procedures. 24/7, Special needs populations
- TsunamiReady (TsunamiSmart) concepts (warnings, dissemination, evacuation maps, signage, awareness, education)

5. Tsunami Exercise, Sept 2016

End-to-end (functional?)
 Tsunami Exercise, including evacuation of community where maps developed





Earthquake & tsunami drill Arica and Parinacota, Chile. 2010

Official Ceremony: Tsunami Evacuation Map

Course Development Team Meeting

Honolulu, Hawaii. 22-25 June 2015.

Participants

- Bernardo Aliaga, UNESCO/IOC
- Brian Yanagi, ITIC*
- Carolina Hincapie, CTWP (starting 01 Aug)
- Chris Moore, NOAA/PMEL
- Crystal van Beelen, Honolulu C&C DEM*

- David Coetzee, NZ MCDEM
- Diego Arcas, NOAA/PMEL
- Gretchen Chiques, NOAA/OCM*
- Laura Mylene Kong, ITIC*
- Villegas, PHILVOCS*
- Nicolas Arcos, ITIC*
- Peter Hirai, Honolulu C&C DEM*
- Tim Walsh, WA DNR*

*On-site participants



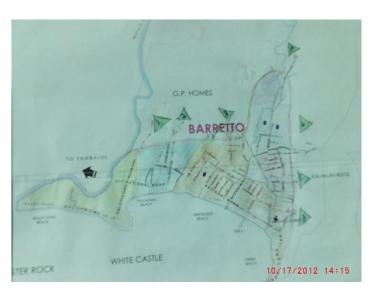
On-site meeting participants

Course Development Team Meeting

Presentations on **methodology** and **tools**

- Inundation and evacuation mapping best practices: Caribbean, Hawaii, New Zealand, Washington State, Philippines, UNESCO/IOC
- Hazard and evacuation mapping tools: ComMIT, GIS, locally/community generated





Left: Washington State Right: Philippines

Course Development Team Meeting

Outcomes: Training 1 Agenda - ComMIT

Day 1	Day 2	Day 3	Day 4	Day 5
End-to-End Tsunami Warning System	EQ Source Parameters	Modeling Hazard Assessment	Hazard Assessment Products	Hazard Assessment Implementation (Hands-on)
EQ Tectonics & Hazard	Forecast Methodology			
Tsunami Hazard for Region	Tsunami Modeling using ComMIT	Tsunami Modeling (Types)	Hazard Assessment Implementa tion (Hands- on)	Hazard Assessment Results Presentation
Tsunami Science	ComMIT Installation			
Bathymetric & Topo	Reference and SIM Creation			
Grids		Hazard Assessment Exercise (Hands-on)		Future Direction (Goals and Timelines for next training)
		Modeling Time (Hands-on)		Certificate Presentation









Looking to highlight NTHMP best practices!

Thank you

Nicolás Arcos, Laura Kong UNESCO/IOC – NOAA International Tsunami Information Center